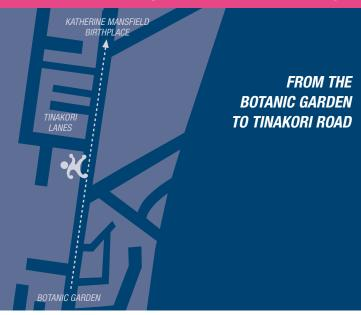
# WALK 5 EXPLORE WELLINGTON

Discover the Heritage and Public Art in the City



POSITIVELY Wellington.govt.nz ME HEKE KI PÖNEKE | Wellington

Absolutely

10 PREMIER

Tinakori Road

The Prime Minister's

official residence

HOUSE

since 1865. A small cottage, built in

the house was extended and sold to

thought to have been designed by his

father-in-law William Clayton. In 1935

Labour Prime Minister Michael Joseph

Savage refused to live in such a grand

restored in 1990 to mark the first 150

The extensive gardens are the last two

years of New Zealand's nationhood.

adjoining town acres in Wellington -

a reminder of the size of some of the

estates that once existed in the area.

house and it was converted into a

dental clinic. The house was fully

the Crown in 1865. Premier Julius

Vogel made substantial additions

1843, originally stood on the site. Later



#### TINAKORI ROAD

Tinakori Road has some of the finest houses in Wellington. The northern Tinakori Road area was home to some of the wealthiest and most

influential Wellingtonians, whose names are linked with well-known companies, towns, streets or parks.

This part of Thorndon, though, nearly had an even more distinguished history. In 1865 Parliament authorised the purchase of the area in front of Katherine Mansfield's Birthplace as the proposed site of the Governor's residence, General Assembly and government offices. This was part of preparations for the shift of central government from Auckland to Wellington. Eventually the site at Molesworth Street (Walk 4) was chosen.

### 1 BOTANIC GARDEN

(See over)



2 THE ANCHORAGE 31 Patanga Crescent

Built in the 1890s for Alfred Boardman, the

manager of South British Insurance. The house was named The Anchorage by the Holm family, whose patriarch, Ferdinand Holm, established the Holm Shipping Line. The Holms lived here from 1879 until 1979.



**3 FERNBANK STUDIO** 194a Sydney Street

West (\*) This cottage was built

in 1877 and was the home of one of New Zealand's finest artists. Rita Angus, from 1955 until her death in 1970. The magnolia tree in the garden often appeared in her paintings. The house is now used by artists in residence and was restored by the Thorndon Trust.



#### 4 GRANNY COOPER'S COTTAGE

30 Ascot Street

This cottage was built in 1862 and named

after the mistress of an early school based in the house from 1867 to 1888. It even had a playground. Wellington City Council created the Thorndon heritage zone after a fight to save the cottage in 1972.



#### 5 SHEPHERDS ARMS

285 Tinakori Road

The original Shepherds Arms was

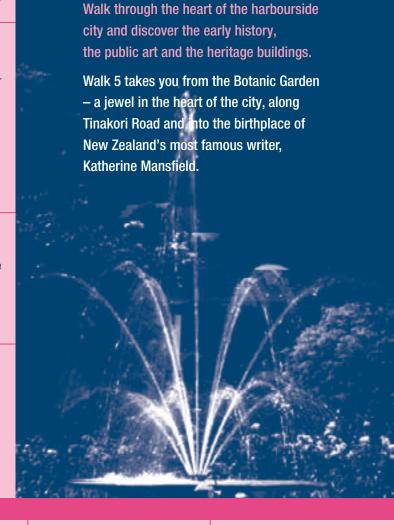
built on this site in 1870 and parts of the original pub are incorporated in the present building.



#### 6 304-314 TINAKORI ROAD

Six tall and slender timber houses built in 1903 in the style of

San Francisco houses of that period. The corrugated iron on their sides was intended to stop the spread of fire.





#### 7 THE WEDGE 20 Glenbervie Terrace

Designed and built in 1906 by architect James Bennie as

speculative housing and well known for its three-sided section.



#### 8 THE MOORINGS 31 Glenbervie Terrace

Built in 1905 and designed and

occupied by architect JS Swan, a yachtsman who often sailed with Alexander Turnbull. The house has a nautical flavour both inside and out. The *Glenbervie* was a New Zealand Company ship that brought some of the first European settlers to Wellington.



# 9 251 TINAKORI

One of the oldest buildings in Wellingtor - this is a small

worker's cottage built in the 1860s.

#### 11 THE SHAMBOCK 230 Tinakori Road

A rare surviving Victorian pub, built

in 1893, it was moved in two parts from its original site at the corner of Hawkestone and Molesworth Streets in 1981. Now an antique store and Indian restaurant.



#### 12 TINAKORI LANES

Aorangi Terrace, Poplar Grove, Calgarry Avenue and Torless

Terrace are four small lanes off Tinakori Road where the cottages, dating from the 1890s, are evocative of the era in which they were built. Number 5 Torless Terrace is thought t date back to the 1850s



#### 13 TOMBS HOUSE 22 Burnell Avenue

Another Chapman-Taylor Arts and Crafts design built in brick

in 1910 for the Tombs family, of publishers Whitcombe and Tombs, later Whitcoulls. Note the hand-wrought gutter brackets and door furniture, leadlight windows and the Marseilles tile roof.



#### 14 PENDENNIS 15 Burnell Avenue

This house was designed by Francis Petre and built about

1875 for William Levin, the son of William Hort Levin - whose name was given to the town of Levin, 'Willie' Levin was a successful merchant. Born a Jew, he switched to Anglicanism and became a prominent member of the Old St Paul's vestry. The magnificent clerestory windows at the top of the house once provided a view of the

harbour. The avenue was named for Annie Burnell Beauchamp, mother of Katherine Mansfield.



#### 15 60 TINAKORI ROAD

This house was designed by leading architect William Turnbull in 1910.



#### 16 50 TINAKORI ROAD

Built in 1896 for Thomas Ronayne, the first general manager

of New Zealand Railways. It was

designed by Frederick de Jersey Clere, who was well known for his designs of churches - including St Mary of the Angels in Boulcott Street.



#### 17 100 HOBSON **STREET**

This house was built by Walter Nathan in 1883. Nathan

later became a partner of Harold Beauchamp, Katherine Mansfield's father, in his general merchant's firm. The Nathan family features in Mansfield's story Prelude.



#### 18 BEERE HOUSE 32 Tinakori Road

Built in 1908 for the

Beere family, this is an early example of

the work of architect James Walter Chapman-Taylor. Designed in the Arts and Crafts style, the walls are of lath and plaster to simulate the whitewashed stone cottages of England.



GRANT ROAD

#### 19 KATHERINE MANSFIELD BIRTHPLACE 25 Tinakori Road

The birthplace of

New Zealand's most famous writer,

Katherine Mansfield Beauchamp (1888-1923). The Beauchamp family lived in the house from the year of her birth until 1893. The house has been restored by a society established to protect the building. The garden reflects the period 1880 to 1900. From 1921 to 1924, the house was also the home of Dr Frederick Truby King, the founder of the Plunket Society, a welfare organisation for mothers and babies. The house is now open to the public.

Please note that most of the houses listed are privately owned and not all can be seen from the street. These are marked with



BOTANIC GARDEN



















TINAKORI ROAD



















# WALK 5 EXPLORE WELLINGTON

FROM THE BOTANIC GARDEN TO TINAKORI ROAD

The significant research, authorship and information provided by the Heritage Trails publications and by Maribeth Coleman, who has photographed and catalogued Wellington's public art over many years is gratefully acknowledged. Heritage Trails booklets covering specific aspects of Wellington's heritage are available from the City Service Centre.



#### **CARTER OBSERVATORY**

New Zealand's National Observatory was opened in 1941. Open to the public for planetarium shows, solar observations and telescope viewing. The visitor centre and planetarium were constructed in 1992, with the planetarium having been relocated

1

3

from Mercer Street. In 2010 the observatory was reopened after a major refurbishment.



#### **CABLE CAR**

2 The Upland Estate Company proposed the construction of a tramline to link the city centre to its planned suburb of Kelburn. Designed by noted engineer James Fulton, construction began in 1901 and was carried out night and day with

much of the work being done by prisoners from the Terrace Gaol. This is the last operating cable car in New Zealand. Visit the Cable Car Museum, located in the building which housed the original winding gear. Here you can see one of the historic cable cars and a trailer along with displays and the winding equipment.



#### **DOMINION OBSERVATORY**

Built in 1907 and originally known as the Hector Observatory, it was renamed the Dominion Observatory in 1925. The observatory was the place where the time of day was accurately determined for the whole of New Zealand using

astronomical observations. It played an international role as part of a global network of timekeeping observatories. There was also a direct cable link to Parliament and the wooden Government Building's clock to ensure that both politicians and public servants would be consistently on time. From 1916 the building was also the site of New Zealand's first seismic research.

#### 1 BOTANIC GARDEN



In 1844, 12 acres of land was set aside for a Botanic Garden. It was not developed until 1868 and was run for the first 23 years by the New Zealand Institute. In 1844 the area was covered in

DRUID HILL H

(G)

dense forest, with many of the original podocarp species (rimu, totara, matai etc) still present. At this time the upper slopes were in kanuka, indicating previous fires in the area. There were also known Maori cultivations in the area towards the Terrace in the Kumutoto block.

In 1871 a further 54 acres of surviving bush were added and much of this remains a rare treasure close to the city centre.

By 1891, when management passed to Wellington City Council, the Garden was nothing like it is today. Due to lack of funding, the Garden was in very poor condition and there were few facilities. In the 1950s and 1960s important features were added including the Lady Norwood Rose Garden and the Begonia and Lily Houses. There are also many notable trees – both native and exotic. The Duck Pond, originally a muddy area where two streams met, has also been called the Frog Pond and the Swan Pond in the past. Former Wellington Mayor Sir Charles Norwood and his family have been generous benefactors to the Garden.

#### ARTWORKS AND MEMORIALS IN THE GARDEN



#### A. Founders' Entrance; 1925

In recognition of the early settlers who set aside the land as a botanic garden in 1844. Built in 1925 and



#### B. Joy Fountain; AR Fraser, 1946

A stone figure surmounting a fountain. One hundred dollars was bequested in 1930 by MJ Kilgour but it was not built until 1946. The fountain was refurbished in 2008.



#### C. Centennial Sundial: Sundials Australia. 1993

Commemorating a century (1891-1991) of management of the Garden by Wellington City Council.



#### D. Sundial of Human Involvement: Charles Stone. 1991 Commemorating the 150th anniversary of the Plimmer family

in Wellington.



TINAKORI ROAD

#### E. Tawhiri-Matea; Cliff Whiting, 1984

A mural in the lobby of the New Zealand Meteorological Service building. The mural depicts events in the Māori creation myth.



#### F. Body to Soul; Mary-Louise Browne, 1996

A black granite staircase with 13 steps engraved with a word sequence BODY to SOUL.



#### G. Rudderstone: Denis O'Connor. 1997

To be walked or passed through. Made from Brazilian Azul blue marble, Italian Carrara marble and black fossil marble.



H. Listening and Viewing Device; Andrew Drummond, 1994 Made of copper and weighing over one tonne. It was constructed in Christchurch in two pieces and transported to Wellington by truck. The original plan to lift the two pieces into place with the Westpac helicopter had to be called off when it was found that its weight was greater than estimated. An Iroquois helicopter had



to be called in from Taranaki to finish the job.



#### I. Peacemaker; Chris Booth, 1991

Comprising basalt boulders given by the Ngati Kura iwi of Northland. Peacemaker particularly attempts to communicate the choice of being peaceful among human beings.



#### J. Peace Flame; 1994

Holding a flame ignited by the atomic bomb dropped on Hiroshima. Presented by the Japanese people to New Zealand in salute to this country's unilateral steps against atomic weapons through its Anti-Nuclear Act



#### K. Hiroshima Stone; 1998

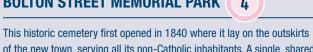
A stone from the former Hiroshima Town Hall and a gift from the city of Hiroshima.



#### L. Inner Form; Henry Moore

Presented to the city by Fletcher Challenge Ltd in 1988 under the Arts Bonus Scheme after negotiations with the Wellington Sculpture Trust, It was originally placed in Midland Park and moved to its present site in 1995.





of the new town, serving all its non-Catholic inhabitants. A single, shared town cemetery, rather than individual church graveyards, was a new concept in England at this time and this liberal concept was welcomed in New Zealand by nonconformists. Anglicans, Jews and Roman Catholics, however, still insisted on separate areas of consecrated ground. So, the cemetery became divided into three sectors; Anglican, Jewish and Public. The Roman Catholic Cemetery is in Mount Street, Kelburn.

Pick up a Bolton Street Memorial Park brochure from the Treehouse for more information on burial sites of some of the city's and country's most important and interesting pioneers. A collection of 250 heritage roses grows among the graves, many of which date from the 19th century. Amid public outcry over the destruction of much of the cemetery during the construction of the Wellington Motorway, some 3700 graves were relocated between 1968 and 1972.



(J) (K)

memory of New Zealand's longest-serving Prime Minister, Richard John Seddon, who led the country from 1893-1906.



## N) MEMORIAL TO HARRY HOLLAND; 1937

Also located in the park is a memorial to Harry Holland, the first leader of the New Zealand Labour Party, to commemorate his work for humanity



#### O) REPLICA OF THE ORIGINAL ANGLICAN MORTUARY **CHAPEL: 1990**

Originally built in 1866 and replicated in 1990. It contains historical displays, artifacts, a register of burials and pamphlets.



#### P) SEXTON'S COTTAGE

One of the oldest houses in Wellington – the former Sexton's Cottage built in 1857 by Charles Mills and men of the 65th Regiment, It was restored in 1978.

